## 70 Old Kings Highway North, Darien, CT



203-226-7101 Ext 7

robert@vidalwettenstein.com

## AVAILABLE FOR SALE OR LEASE 3,300 SF Office Building

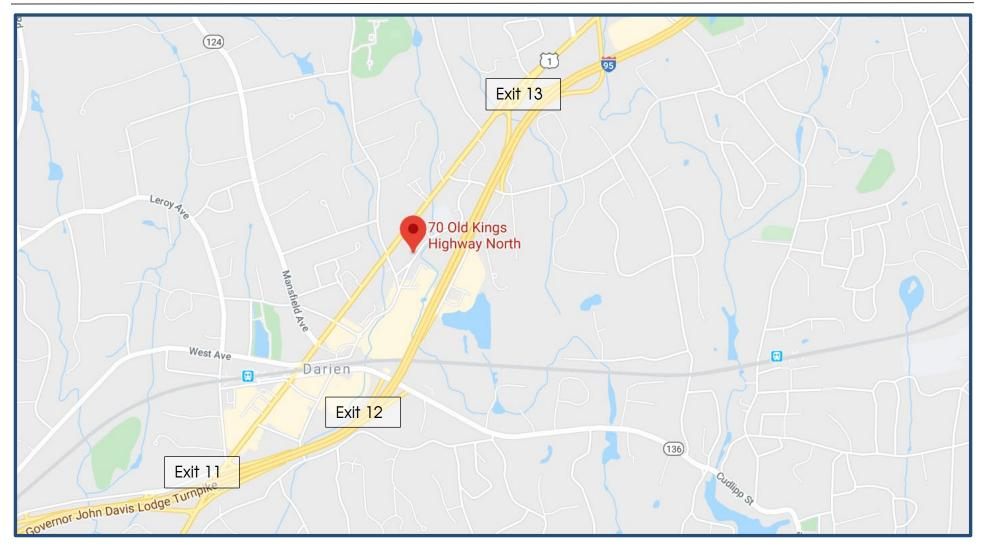
- > Potential expansion
- Abundant parking
- Immediate occupancy
- Many new upgrades to mechanicals, windows and flooring
- > Accessible from I-95 Exit 11, 12 & 13
- Located in downtown Darien, within walking distance to train station, restaurants & upscale retail.
- Additional separate carriage house residential income producing component with attractively landscaped yard on site.
- > Sale price: \$1,699,000
- Lease rate: \$30.00 PSF gross + utilities

All information from sources deemed reliable and is submitted subject to errors, omissions, change of price, rental, and property sale and withdrawal notice.



NIDAL/WETTENSTEIN, LLC

## 70 Old Kings Highway North, Darien, CT



All information from sources deemed reliable and is submitted subject to errors, omissions, change of price, rental, and property sale and withdrawal notice.



VIDAL/WETTENSTEIN, LLC

ZONING CHART	70 OLD KINGS HIGH	WAY NORTH	
ZONING ELEMENT	MN/MAX	EXISTING	PROPOSED
LOT AREA	1/2 ACRE (21,780 SQ. FT.)	0.4354± ACRE (18,967 SQ. FT.)	NO CHANGE
MIN. WIDTH	BO FEET	94.37 FEET	NO CHANGE
MIN. FRONTAGE	BO FEET	100.00 FEET	NO CHANGE
MIN. DEPTH	100 FEET	200.10 FEET	NO CHANGE
MIN. FRONT YARD	30 FT (SEE NOTE A)	18.2± FT (SEE NOTE A)	NO CHANGE
MIN. SIDE YARD	(SEE NOTE B)	S.Oz FT (SEE NOTE B)	NO CHANCE/12.0± F
MIN. REAR YARD	25 FT (SEE NOTE C)	127.1± FT (SEE NOTE C)	123.0± FT (SEE NOTE C)
MAX, BUILDING HEIGHT (STORIES)	2 STORIES	2 STORIES	NO CHANGE
MAX, BUILDING HEIGHT (FEET)	26 FEET	< 28 FEET	NO CHANGE
MAX. BUILDING COVERAGE	DETERMINED BY FAR	N/A	N/A
MIN. FRONT LANDSCAPE DEPTH	30 FT	18.2± FT	NO CHANGE
MAX. DEVELOPED SITE AREA	70%	< 50%	< 50%
MIN. SETBACK FROM ANY RESIDENTIAL OR DOR ZONE	25 FT.	> 25 FT.	NO CHANGE
MAX. FLOOR AREA RATIOS	0.40 OF FIRST 10,000 S.F. OF LOT AREA PLUS 0.20 OF ALL LOT AREA OVER 10,000 S.F.	NOT MEASURED	3,476 SF
MAX. FLOOR AREA OF ALL DWELLING UNITS	1,000 SO. FT. (SEE NOTE D)	N/A	N/A

ZONING CHART	70 - R OLD KINGS	HIGHWAY NORTH	
ZONING ELEMENT	MN/MAX	EXISTING	PROPOSED
LOT AREA	1/2 ACRE (21,780 SQ. FT.)	0.4354± ACRE (18,967 SQ. FT.)	
MIN. WIDTH	80 FEET	94.37 FEET	
MIN. FRONTAGE	80 FEET	100,00 FEET	
MIN. DEPTH	100 FEET	200.10 FEET	
MIN. FRONT YARD	30 FT (SEE NOTE A)	105.3± FT. (SEE NOTE A)	
MIN. SIDE YARD	(SEE NOTE B)	- 0.7'± (1) (SEE NOTE B)	
MIN. REAR YARD	25 FT (SEE NOTE C)	42.5± FT (SEE NOTE C)	
MAX. BUILDING HEIGHT (STORIES)	2 STORIES	2 STORES	
MAX. BUILDING HEIGHT (FEET)	28 FEET	< 28 FEET	
MAX. BUILDING COVERAGE	DETERMINED BY FAR	NOT MEASURED	
MIN. FRONT LANDSCAPE DEPTH	30 FT	18.2± FT	
MAX. DEVELOPED SITE AREA	70X	< 70%	
MIN. SETBACK FROM ANY RESIDENTIAL OR DOR ZONE	25 FT.	> 25 FT.	
MAX, FLOOR AREA RATIOS	0.40 OF FIRST 10,000 S.F. OF LOT AREA PLUS 0.20 OF ALL LOT AREA OVER 10,000 S.F.	NOT MEASURED	

REFER TO SECTION 625 OF THE DARKH ZONING REGILATIONS FOR NOTES A THROUGH D AS REFERRED TO ABOVE.

(1) FOR ZONING PURPOSES, THE MINIMUM DISTING SIDE YARD MAY, IN THIS CASE, DE INTERPRETED TO BE ZERO FEET.

NOT MEASURED

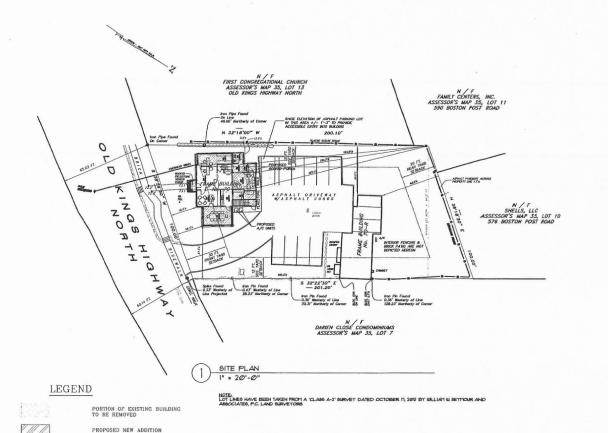
1,000 SO, FT. (SEE NOTE D)

LOT AREA = 18,967± Sq. FT. OR 0.4354± ACRE



70 & 70-R OLD KINGS HIGHWAY NORTH
DARIEN, CONNECTICUT

ASSESSOR'S MAP 35, LOT 14
PROPERTY IS LOCATED IN A 'DB - 2' ZONE.



IND COUNTRY INFO INE IMPRO AND DESIGN INCORPORATED REFEIN IS AN INSTRUMENT OF PROFESSIONAL SERVICE AND THE PROPERTY OF REIL HAUCK ARCHTECTS, LLC, AND IS NOT TO BE USED IN WHOLE OR IN PART FOR ANY EXTENSION OF THES PROJECT OR FOR ANY OTHER PROJECT WITHOUT THE WIRTTEN AUTHORIZATION OF MEE, HAUCK WIRTTEN AUTHORIZATION OF MEE, HAUCK

NEIL HAUCK ARCHITECTS

de la recentificación de la constantia del constantia de la constantia della constantia de la constantia de la constantia della constantia della constantia de

203-655-9340 f:203-656-0213 859 Post Road Darien, CT 06820 neilhauckarchitects.com



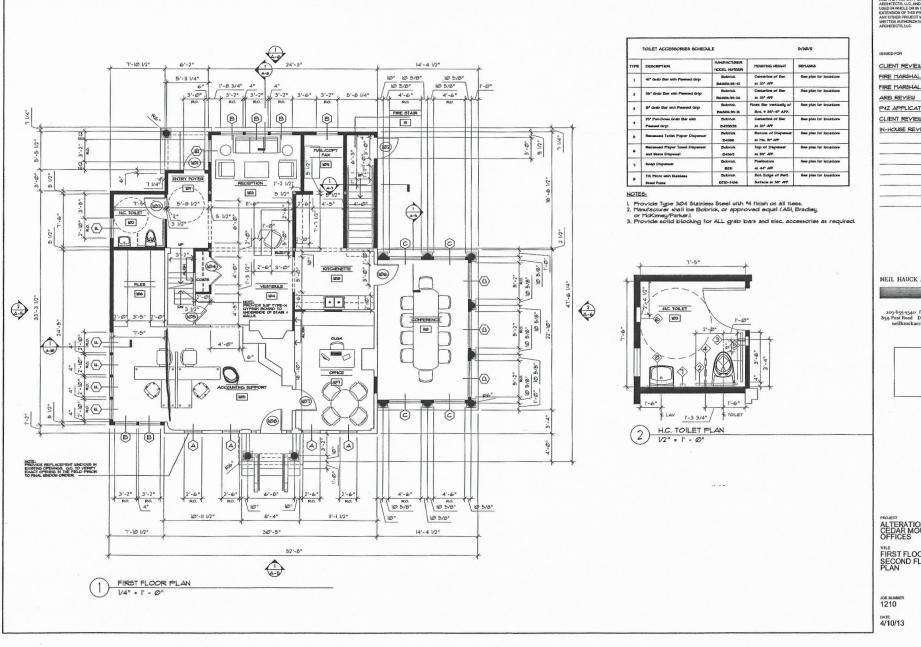
ALTERATIONS to CEDAR MOUNTAIN MGMT OFFICES

ARCHITECTURAL SITE PLAN

100 NUMBER 1210

SP-1

DATE 4/10/13



IT IS LOUWENT AND THE BUENS AND DESIGN INCORPORATED HERBIN IS AN INSTRUMENT OF PROFESSIONAL SERVIN AND THE PROPERTY OF NEIL HAUCK ARCHITECTS, LLC, AND IS NOT TO BE USED IN WHOLE OR BY PART FOR ANY EXTENSION OF THIS PROJECT OR FOR ANY OTHER PROJECT WITHOUT THE WRITTEN AUTHORIZATION OF NEIL HAUM ARCHITECTS, LLC.

CLIENT REVIEW 10/2/12 10/3/12 10/11/12 P4Z APPLICATION 10/17/12 CLIENT REVIEW 2/28/12 IN-HOUSE REVIEW 4/10/12

NEIL HAUCK ARCHITECTS

203-655-9340 f:203-656-0213 859 Post Road Darien, CT 06820 neilhauckarchitects.com



ALTERATIONS to CEDAR MOUNTAIN MGMT OFFICES

FIRST FLOOR PLAN AND SECOND FLOOR FRAMING PLAN

A-2

