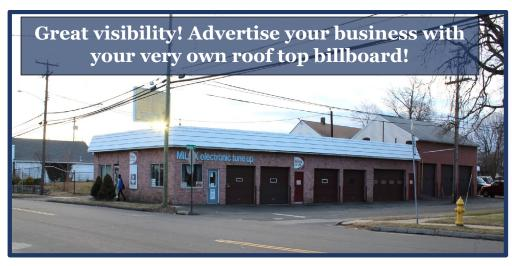
1289 Stratford Avenue, Stratford, Connecticut



Sale Price: \$625,000

> Taxes: \$12,490

Rare opportunity to take advantage of a property that hasn't been on the market for almost 40 years. Ideal for automotive and contractor use.

Minutes away from I-95 exit 31 & 32.

For additional information please contact Silvester Garza 203-226-7101 Ext 8 Silvester@vidalwettenstein.com

Available for Sale

4,975± square feet

- > .26 Acres
- Zoned Retail / Commercial
- Opportunity Zone
- Masonry construction
- > 14-18" Clear Ceiling Height
- 8 drive in doors
- City water, sewer, & natural gas
- Hot air heat and air conditioned; wall unit
- Built in 1963, flat roof installed 1999
- Not in a flood zone
- Rear lot for more parking!

All information from sources deemed reliable and is submitted subject to errors, omissions, change of price, rental, and property sale and withdrawal notice.



NIDAL/WETTENSTEIN, LLC

1289 Stratford Avenue, Stratford, Connecticut



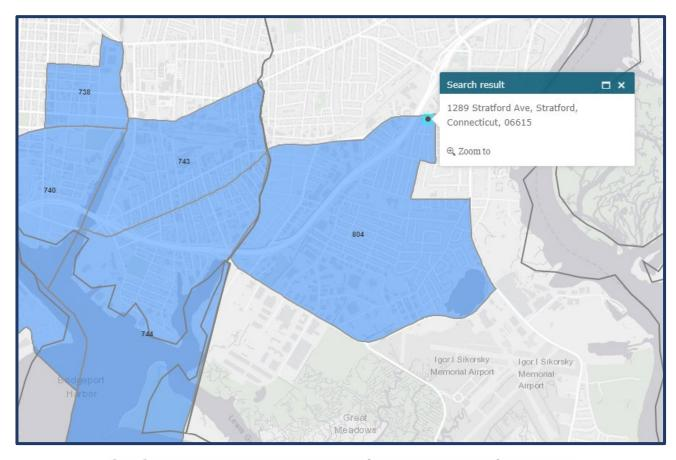




All information from sources deemed reliable and is submitted subject to errors, omissions, change of price, rental, and property sale and withdrawal notice.



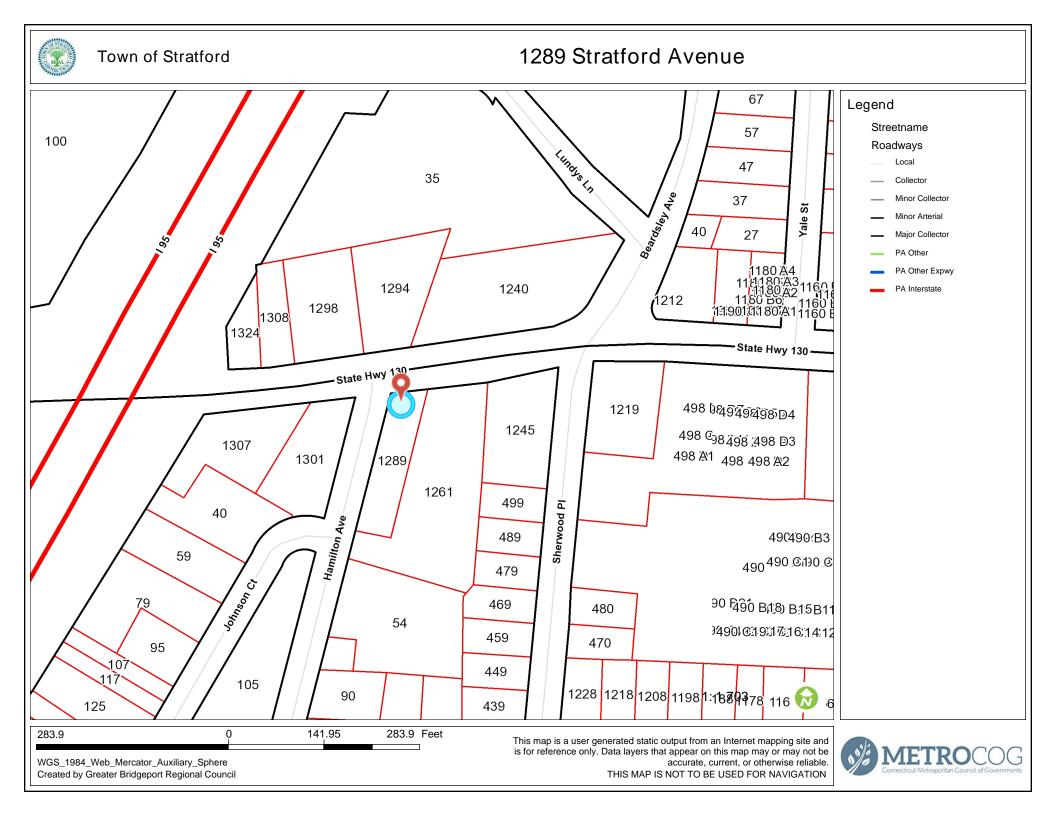
1289 Stratford Avenue, Stratford, Connecticut



CT Opportunity Zones- click to find out more information.

All information from sources deemed reliable and is submitted subject to errors, omissions, change of price, rental, and property sale and withdrawal notice.





QPublic.net Town of Stratford, CT

Summary

17206 1638000 1289 STRATFORD AVE 40 /8 /10 /24 Dev Lot. LT S/S 332 Auto Repr 25A 0804 0.26 Parcelld Account Number Location Address Map-Block-Lot

Use Class/Description Assessing Neighborhood Census Tract Acreage



KUCHTA RONALD G (60%) & 1289 STRATFORD AVE STRATFORD, CT 06615

Appraised Value

	2018	2017
+ Building Value	\$251,200	\$251,200
+ XF Value	\$0	\$0
+ OB Value	\$3,300	\$3,300
+ Land Value	\$193,000	\$193,000
+ Special Land Value		
+ Total Appraised Value	\$447,500	\$447,500
+ Net Appraised Value	\$447,500	\$447,500
+ Current Assessment	\$313,250	\$313,250

Assessment History

	2018	2017
+ Building Value	\$175,840	\$175,840
+ OB/Misc	\$2,310	\$2,310
+ Land	\$135,100	\$135,100
+ Total Assessment	\$313,250	\$313,250

Land

Use	Class	Zoning	Area	Value
332 Auto Repr	С		0.26 AC	\$193,000

Commercial Building

Building # 1
Style Service Garage
Actual Year Built 1963
Gross Area 4975
Stories 1.00
Exterior Wall Brick Veneer
Interior Wall Wall Height 14
Roof Cover Roof Structure
Floor Type Heat Fuel Hot Air-no Duc
AC Type None
Sprinkler O1
Construction
Plumbing Average
Comm Walls 1

1 1

1 24

Minim/Masonry
Minim/Masonry
Minim/Masonry
Minim/Masonry
Minim/Masonry
Minim/Masonry
Minim/Masonry
Minim/Masonry
Goncr-Finished
Hot Air-no Duc
Ac Type None
Sprinkler O1
Construction
Plumbing Average
Comm Walls

Building Sub Areas

Code	Description	Living Area	Gross Area	Effective Area
AOF	Office Area	585	585	790
BAS	First Floor	4390	4390	4390
	Totals	4975	4975	5180

Out Buildings\Extra Features

Description	Sub Description	Area	Year Built	Value
Paving	Asphalt	5000S.F.	1970	\$3,300

Sales History

Sales Date	Type of Document	Grantee	Vacant/Improved	Book/Page	Amount
04-07-2014		KUCHTA RONALD G (60%) &	Improved	3777/0006	\$0
09-29-1982		KUCHTA RONALD G (50%) &	Improved	0573/0997	\$165,000
06-04-1979		CARMAN MORTIMER S & ETALS	Improved	0541/0025	\$0
02-08-1979		RODIE WILFRED J (CONSERVATOR)	Improved	0537/0806	\$0
04-05-1976		STERBINSKY WILLIAM R JR & JOYCE	Improved	0505/0920	\$0
08-21-1975		STERBINSKY JOYCE ANN CURCIO	Improved	0500/0928	\$0
04-11-1972		CURCIO SIRKKA	Improved	0472/0936	\$0

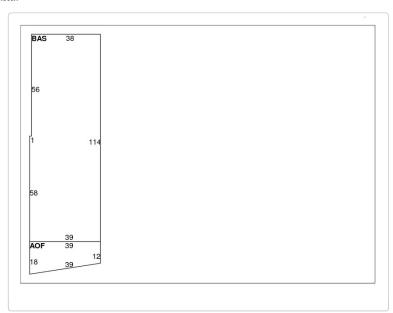
Recent Sales in Neighborhood



Generate Owner List by Radius



Sketch



Photos



$\textbf{No data available for the following modules:} \ \textbf{Building Data}, \textbf{Permit Information}.$

The Town of Stratford Assessor makes every effort to produce the most accurate information possible. No warranties, expressed or implied are provided for the data herein, its use or interpretation. The assessment information is from the last certified tax roll. All other data is subject to change.

User Privacy Policy

GDPR Privacy Notice

Last Data Upload: 1/24/2020, 8:07:18 PM Version 2.3.37

